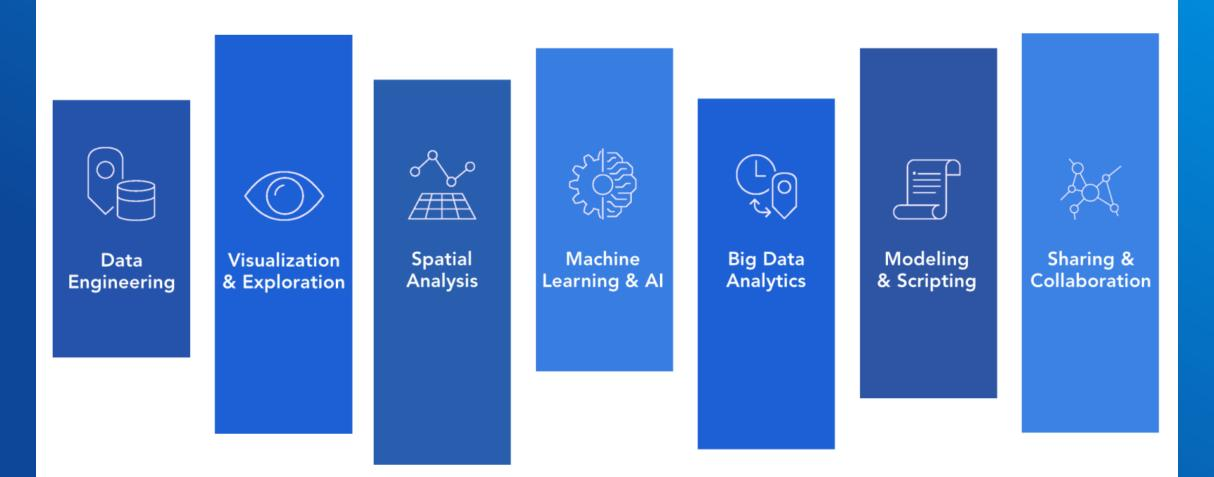


# **SDMX Integration for ArcGIS**

Kate Hess

### Why ArcGIS

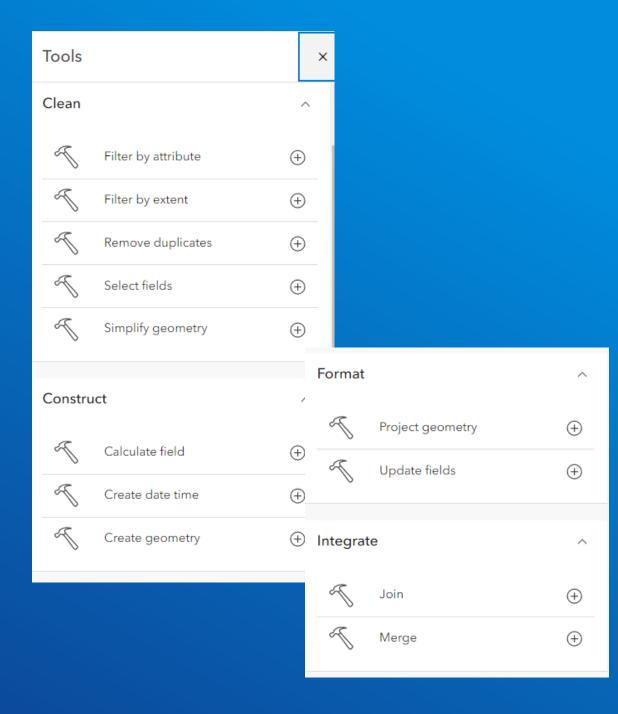
The value of spatially enabling your SDMX data

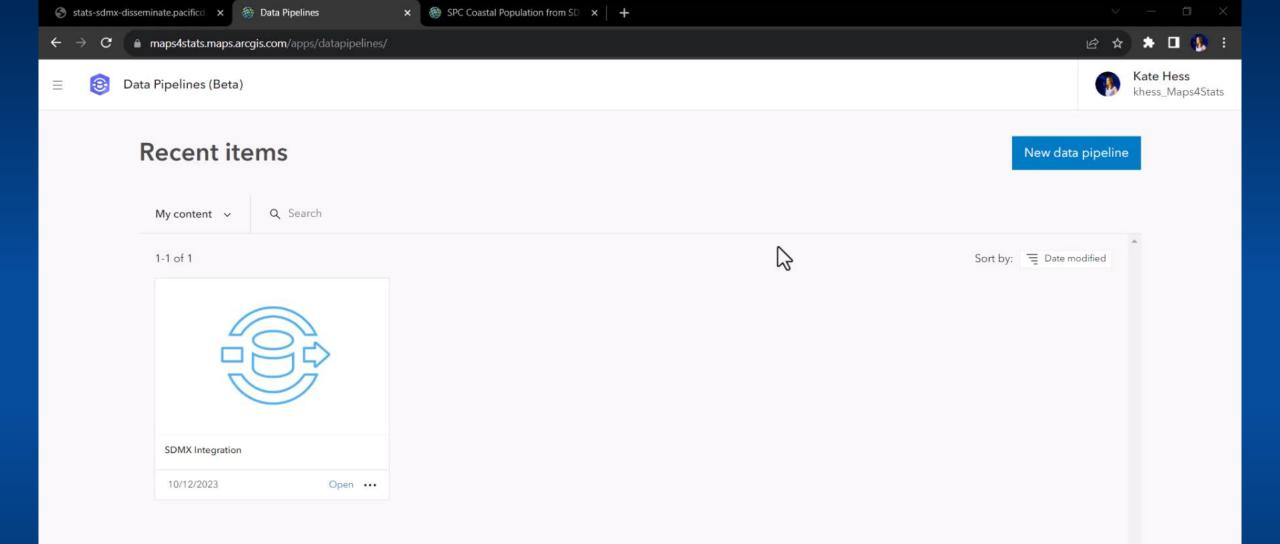


## **New SDMX Integration**

Import your data with Data Pipelines

- Streamline the data import process, saving time and effort to focus on data analysis and interpretation
- No coding required
- Import SDMX in csv format





### **GIS** and **Dissemination**

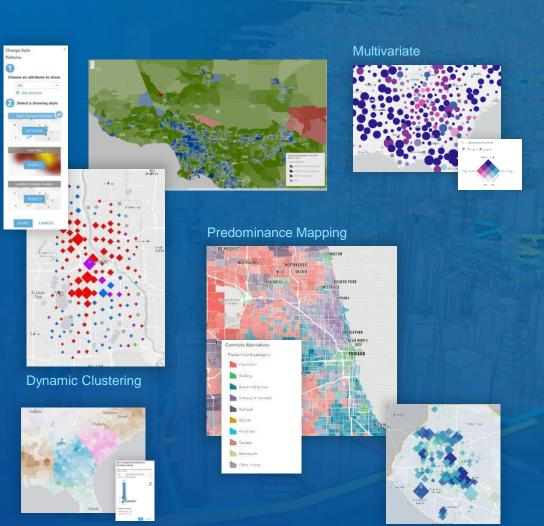
Dynamic and Data-driven Smart Maps

- Geographic aggregation of data
- Information products including maps, reports, atlases, and interactive websites
- Marketing of geographic census products
- Outreach and education
- SDGs measure, monitor and report



Story Maps





Graduated Symbols

ArcGIS, with the added integration of SDMX data importing, offers official statistics agencies a powerful solution for enhancing data analysis, visualization, and decision-making. By leveraging the spatial context and advanced tools provided by ArcGIS, agencies can unlock the full potential of their data and drive meaningful insights for informed decision-making.

# Feedback please!

<u>Kate Hess - khess@esri.com</u> Richard Estephan - restephan@esri.com



Copyright © 2023 Esri. All rights reserved.